FOR LEASE

<u>Kenaston Common</u>

1550-1626 KENASTON BOULEVARD, WINNIPEG, MB



~ Retail Spaces Located Along McGillivary and Kenaston Boulevard ~



Kenaston Common Shopping Centre

LOCATION

PREMIERE SHOPPING DESTINATION LOCATED WITHIN WINNIPEG IN THE HEART OF WINNIPEG'S MOST AFFLUENT COMMUNITIES.



CENTRE SIZE OF 257,222 SQ. FT.



LIGHT-CONTROLLED INTERSECTION WITH TWO POINTS OF ACCESS.

EXPOSURE

AVG. DAILY TRAFFIC COUNT OF 82,400 VEHICLES/DAY AT KENASTON BLVD. & MCGILLIVRAY BLVD.

OPEN QUALITY

JOIN DOZENS OF NATIONAL ANCHOR TENANTS WITHIN A FIVE-MINUTE DRIVE INCLUDING IKEA, WALMART, COSTCO AND LOWE'S.

RENTS

VERY ATTRACTIVE RENTAL RATES AND LOW OPERATING COSTS. CONTACT AGENT FOR MORE INFO.







Retail Aerial



Kenaston Common



Site Plan



4. HSBC 5.

1.

2.

3.

- David's Bridal 6.
- 7. Leased
- 8. Daniadown Home
- Oakley Optical 9.
- 10. Sushi Hon

- 14. Sally Beauty
- 15. Physiotherapy
- 16. Physiotherapy
- 17. Available (1,880 sq. ft.)
- 18. Henry's
- 19. Indigo
- 20. Clay Oven

- 24. Available (1,034 sq. ft.)
- 25. Marble Slab Creamery
- 26. Cinnaholic
- 27. Stitch City
- 28. Daye Chiropractic
- 29. Dental Centre
- 30. Popeyes Supplements

- 31. Available (2,544 sq. ft.)
- 34. Bulk Barn
- 35. Golf Town
- 36. Petland
- 37. RBC
- 38. Nation West Insurance

Kenaston Common

Availability

ADDITIONAL RENT

UNIT

GLA

ELECTRICAL

RTU/HVAC

FLOORING

TAXES (depending on unit area)	*\$11.05 per sq. ft.
CAM (inclusive of mgmt. fee) (fixed with a 4% annual increase)	\$5.74 per sq. ft.
TOTAL	\$16.79 per sq. ft.

Wood Plank



Vinyl

NET RENTAL RATE

Contact Agent

Tile/Vinyl

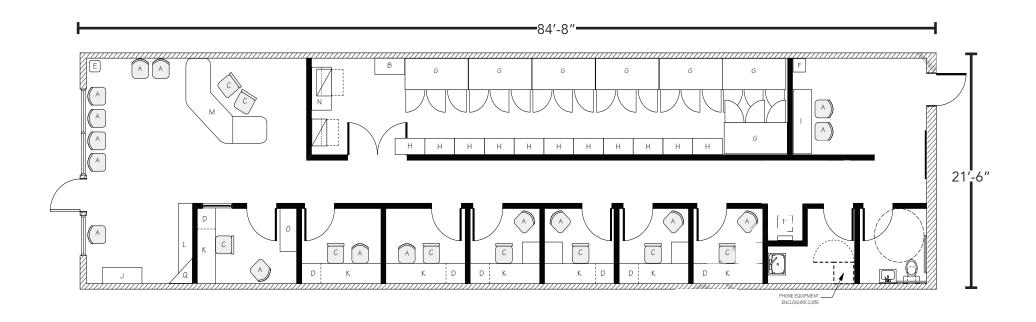
	Control tour	CONTRACTOR DESCRIPTION	RYPNSTIC AVEDA	
7	17	24	31	
2,099 sq. ft. (+/-)	1,800 sq. ft. (+/-)	1,034 sq. ft. (+/-)	2,544 sq. ft. (+/-)	
200A, 120/208V, 3PH-3W	200A, 600V	200A, 600V	120/208V, 100A	
7 Ton	10 Ton	7.5 Ton	8.5 Ton	

Carpet/Vinyl





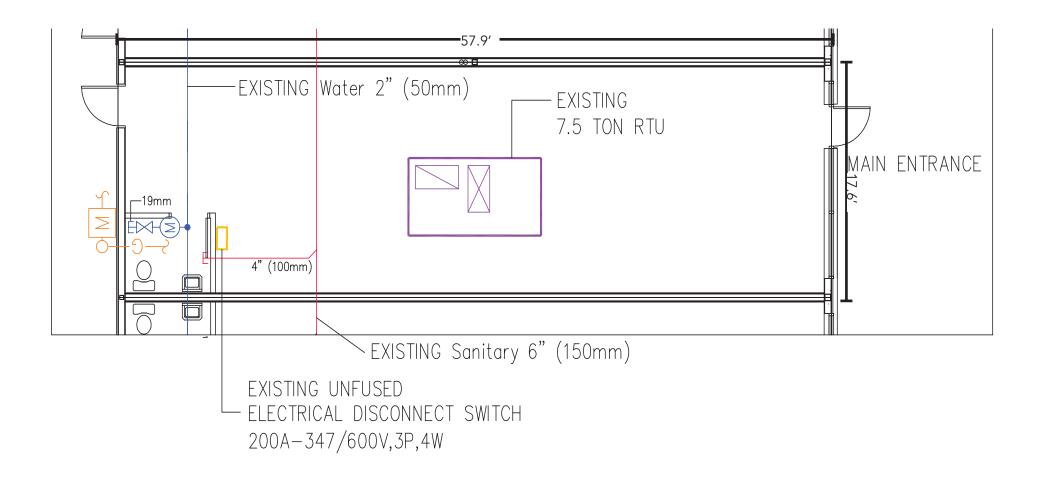
Unit 17 Floor Plan







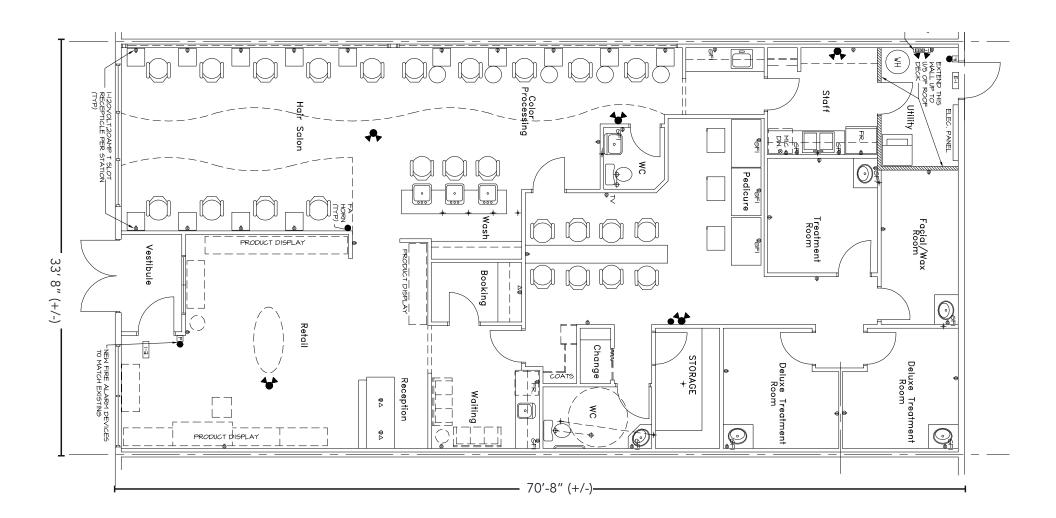
Unit 24 Services Plan







Unit 31 Floor Plan



Demographics

POPULATION

0		
I	2020	2030 (Forecast)
1 KM	7,654	9,991
3 KM	34,324	43,694
5 KM	106,254	126,125
TRADE AREA	133,556	158,729

MEDIAN AGE

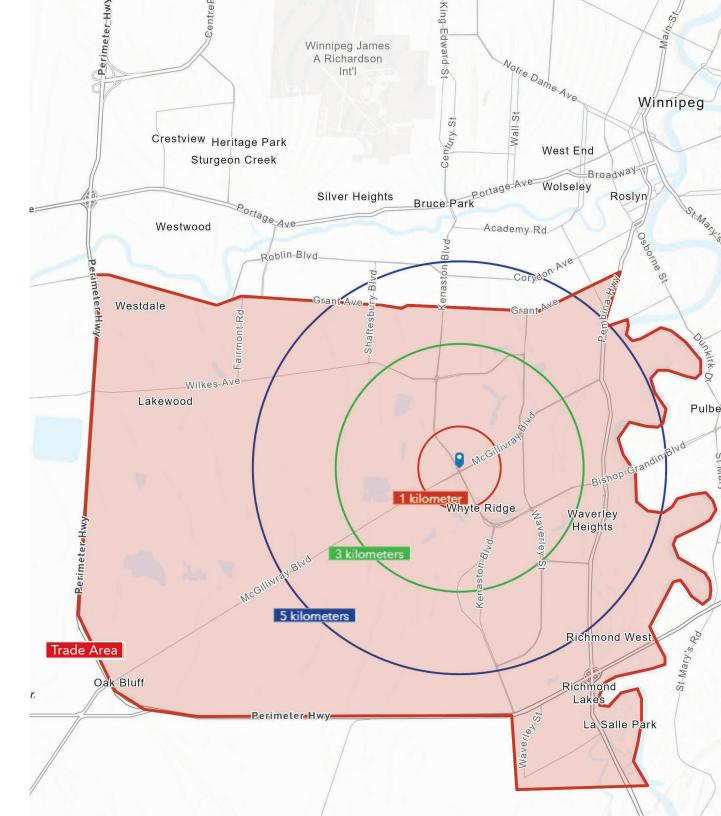
	Median Age
1 KM	40.9
3 KM	38.8
5 KM	36.8
TRADE AREA	37.2

HOUSEHOLD INCOME

	2020	2030 (Forecast)
1 KM	\$147,748	\$185,430
3 KM	\$155,130	\$195,355
5 KM	\$123,018	\$158,416
TRADE AREA	\$120,020	\$154,812

HOUSEHOLDS

	Total Households
1 KM	5,212
3 KM	11,051
5 KM	38,766
TRADE AREA	48,514





CAPITAL COMMERCIAL REAL ESTATE SERVICES INC.

300 - 570 Portage Avenue, Winnipeg, Manitoba R3C 0G4 T (204) 943-5700 | F (204) 956-2783 | capitalgrp ca

Contact

MARIO POSILLIPO, Senior Advisor, Sales & Leasing (204) 985-1373

PRESLEY BORDIAN Senior Advisor, Sales & Leasing (204) 985-1356

slev.bordian@capitalgrp.ca

Disclaimer: Capital Commercial Real Estate Services Inc. ("Capital") does not accept or assume any responsibility or liability, direct or consequential, for the information set out herein, including, without limitation, any projections, images, opinions, assumptions and estimates obtained from third parties. This information has not been verified by Capital, and Capital does not guarantee the accuracy, correctness and completeness of this information. The recipient of this information in this document prior to placing any reliance upon it. The information may change and any projections in this document prior to placing any reliance upon it. The information may change and any property described in this document may be withdrawn from the market at any time without notice or obligation to the recipient from Capital.